#### **State of the Willamette 2020**

# OWEB & Willamette Anchor Habitat Investments

Andrew Dutterer, OWEB




## **OWEB Role & Programs**

- OWEB Focused Investment Partnerships (FIP)
- Willamette River Anchor Habitat Investments
- OWEB Open Solicitation & other funding programs

Willamette Confluence and Turtle Flats (near Eugene/ Springfield)Owned and restored by The Nature
Conservancy and Friends of Buford Park.

# Focused Investment Partnerships (FIP)

- Partnership-based, strategic restoration
- Strategic Action Plan
- Results chain & theory of change
- Partnership prioritizes projects for FIP funding



#### Willamette River Anchor Habitat Investments

- BPA/MMT/OWEB funding partnership
- Willamette River Anchor Habitats
- Solicitation once per year
- 2020 Updates







#### **2020 Solicitation & Review Timeline**

Date	Action		
January	Solicitation opens		
April 17	Applications due to OWEB		
May 11-15	Technical review mtg. #1		
May 29	TRT feedback to applicants		
June/July	Site visits		
August 21	Revised applications due to OWEB		
September 14-25	Technical review mtg. #2		
Oct. – Nov.	HTT/MMT funding decisions		
Dec. – Jan. 2021	Grant agreements		

### **Looking Ahead...**

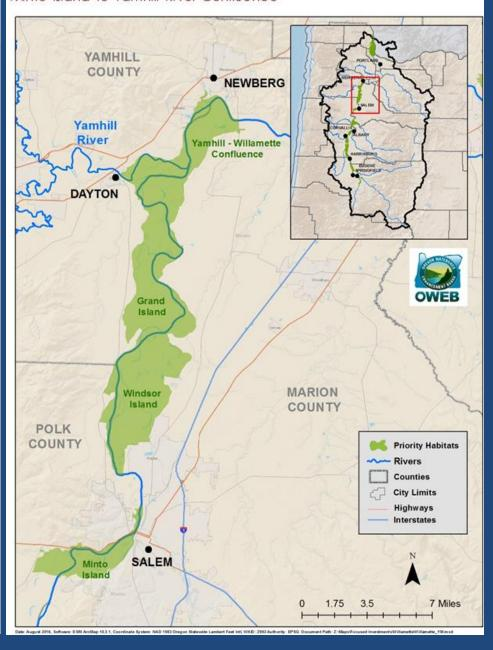
- FIP & Anchor Habitat Investments through 2021
- OWEB Open Solicitation
- OWEB Partnership Technical Assistance
- Reapply to the FIP program

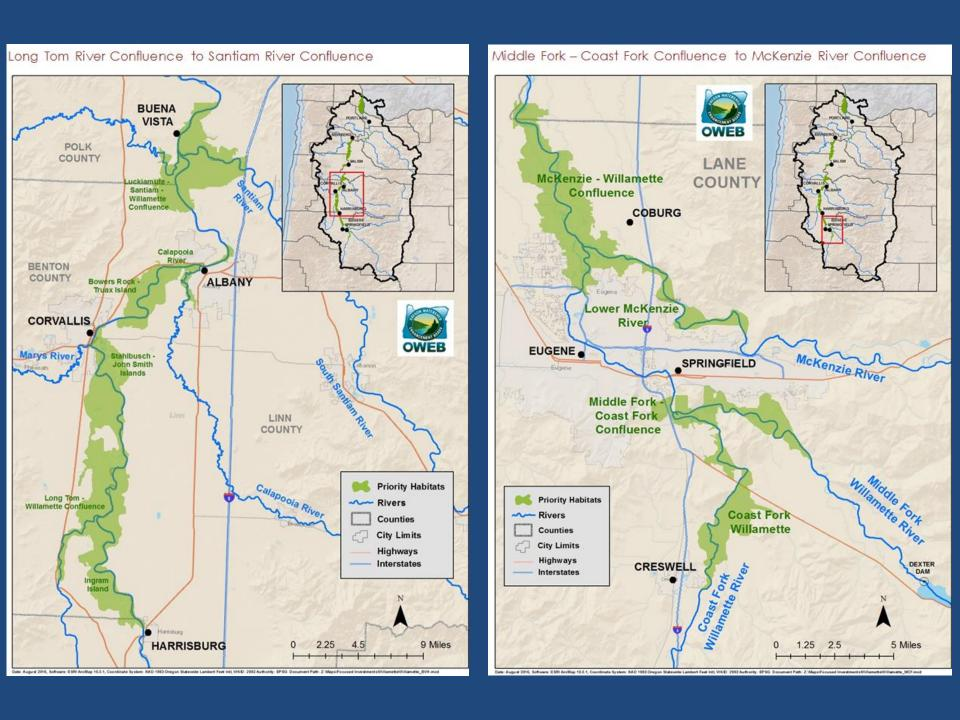


Photo 3: Aerial Flooding Photos-Bowers Rock State Park and Greenbelt Land Trust Little Willamette property during January 2012 flood event (Photo Credit: Calapooia Watershed Council).

#### **Anchor Habitat Maps** Molalla/Pudding River Confluences to Columbia River Confluence Priority Habitats ~~~ Rivers Counties City Limits Highways Interstates COLUMBIA COUNTY SCAPPOOSE Columbia River Bottomlands Hayden Island WASHINGTON COUNTY Governmen PORTLAND ULTNOMAH COUNTY OREGON CITY Pudding - Molalla NEWBERG CLACKAMAS COUNTY Yamhill - Willamette 10 Miles 2.5 5 Confluence

Minto Island to Yamhill River Confluence







With landowners and public partners, we intend to restore more than ten miles of river habitat and plant over 2000 acres of floodplain forest on the Willamette River over the next decade. Planting trees and improving habitat helps keep our water clean and creates conditions where wildlife thrive.